Welcome • ERIE

Town of ERIE

2019 COMMUNITY PROFILE

Situated in the heart of Colorado's major economic and population centers and in close proximity to world-class research and academic institutions, Erie is a full-service community that provides state of the art infrastructure and support to our corporate and retail business partners.

ERIE AT A GLANCE

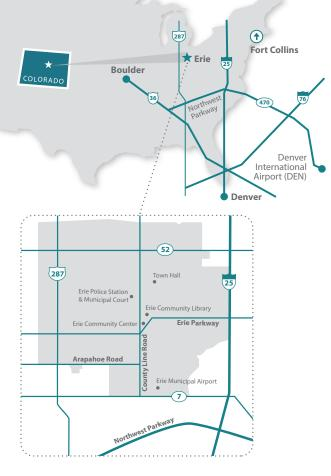
Population - 2019	28,308
Median Age	37
Median Household Income	\$116,860
Planning Area Square Miles	48
Incorporated Square Miles	19.8
Acres of Parks & Open Space	300
Budget - 2019	\$115,712,300
Population Estimate - 2032	34,717
Number of Households	9,912

2019 Town of Erie Mill Levies:

Total	15.1
Public Safety Building Construction Bond	0.550
Erie Community Center Construction Bond	3.252
Trails & Natural Areas Acquisition	4.000
General Operating Funds	7.288

Services

Police, Water, Sewer, Street, Storm Drainage, Airport, Parks, Recreation, Open Space



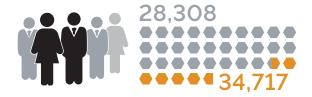
The Town of Erie is located in Boulder and Weld Counties, just west of I-25 for easy access to I-70, Denver International Airport (DEN) and Colorado's entire Front Range. Erie's planning area spans 48 square miles, extending from the north side of State Highway 52 south to State Highway 7, and between US 287 on the west and Interstate 25 to the east.



- 35 Minutes to DEN Airport
- 25 Minutes to Denver
- 20 Minutes to Boulder

Market Study

POPULATION & GROWTH



PROJECTED POPULATION GROWTH BY 2032 FOR ERIE

COMMUNITY



TOWN OF ERIE



MEDIAN HOUSEHOLD **INCOME 2018**



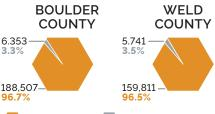
DENVER METRO



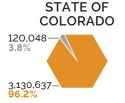
ERIE CO

PROJECTED HOUSEHOLDS BY 2032

LABOR FORCE













59.5%

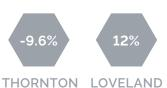


RETAIL LEAKAGE/SURPLUS

ERIE









BOULDER

NOTABLE GAPS FOR ERIE

GAP

SALES POTENTIAL

FOOD & BEVERAGE RETAILERS FOOD & BEVERAGE RESTAURANTS \$52M

\$75.5M \$71.5M

GENERAL MERCHANDISE RETAILERS

Development

INFRASTRUCTURE

Utilities

Electrical service: Xcel Energy

Natural gas service: United Power Xcel Energy and Black Hills Energy

Water service: Town of Erie

Treatment Capacity

State of the art microfiltration Water Treatment Facility: 9.9 MGD

Reclamation Capacity

Water Reclamation Facility: 1.5 MGD Irrigation

1,000 acre foot reuse water reservoir provides irrigation for Town parks, golf course and future areas.

TOP ERIE EMPLOYERS

1	Town of Erie	# Employees 259
2	King Soopers	250
3	Safeway	83
4	Lazy Dog	47
5	Aspen Ridge Preparatory School	42

MAJOR AREA EMPLOYERS

1		ployees 13,300
2	CenturyLink	5,000
3	St. Vrain Valley School Dist.	4,900
4	Boulder Valley School Dist.	4,300
5	Ferrellgas	3,908
6	JBS	2,600
7	Boulder County	2,500
8	Foothills Hospital	2,000
9	Boulder Community Health	1,764
10	Medtronic, Inc.	1,600

RESIDENTIAL DEVELOPMENT & POPULATION FORECASTS

YEAR		HOUSEHOLDS	POPULATION
2017	ŝ	3,471	9,925
2022	ZOTE 5	4,082	11,682
2017	Σ	14,446	39,129
2022	WE (10)	16,786	44,877
2017	ÆTI	99,804	99,804
2022		111,204	111,204

Measured from the intersection of Erie Parkway and County Line Road.

ERIE TRAFFIC COUNTS

INTERSECTION	AADT
I-25 & Erie Pkwy.	121,000
I-25 & Hwy. 52	
Erie Pkwy. & County Line Rd.	20,000
Hwy. 7 & Sheridan Pkwy.	26,000
Hwy. 7 & Bonanza/Lowell	31,000
Erie Pkwy. & County Rd. 5	500
Hwy. 287 & Arapahoe Rd.	50,000

SALES & USE TAX

Tax District	Weld County Inc. prior to 1994	Weld County Inc. since 1994	Boulder County
State of Colorado	2.9%	2.9%	2.9%
County			0.985%
Town of Erie	3.5%	3.5%	3.5%
Regional Transportation District		100%	100%
Cultural District			0.10%
Total	6.4%	7.4%	8.485%

- No head/occupational tax
- Colorado Individual Income Tax and Corporate Income Tax is a flat rate of 4.63%

Community

LOCAL PARKS & RECREATION



Residents that have access to at least one park within one mile of their home.

Neighborhood Parks	13
Community Park	1
Sports Complex	1
Special Purpose Parks Skate Park & Dog Park	2
Reservoirs	2
Singletrack Bike Trails	2
Golf Course	1
Velodrome	1
Miles of Trails	58
Total Acres of Parks & Open Space	1,300

REGIONAL **PARKS & RECREATION**

Eldora Mountain Resort	36 mi
Red Rocks Park & Amphitheater	37 mi
Rocky Mountain National Park	45 mi
Winter Park	88 mi
Garden of the Gods	95 mi
Copper Mountain	100 mi
Summit Valley Ski Resorts Breckenridge, A-Basin, Keystone	103 mi
Vail	119 mi
Steamboat Springs	178 mi
Aspen Valley Ski Resorts Aspen, Snowmass, Highlands, Buttermilk	217 mi
Crested Butte Mountain Resort	250 mi

SCHOOLS

Number of schools in our community served by Boulder Valley and Saint Vrain Valley School Districts.



Grades K-5



Grades K-8



Grades 6-8





Charter



Regional Colleges

TRANSPORTATION

Airports

Erie Municipal Airport (EIK), located on Highway 7, is three miles west of I-25 and includes a 4,700 foot concrete main runway open for use 365 days a year. FBO services include aircraft and hangar rentals, flight instruction, aircraft repair, fuel sales and tie-downs.

Erie also has convenient access to Denver International Airport (DEN), Rocky Mountain Metropolitan Airport (BJC), and Northern Colorado Regional Aiport (FNL).





HISTORY

Town of Erie incorporated. Building lots could be purchased for \$60

193

Town of Erie's first airmail delivery

1938

First Annual Hot Air Balloon Festival (60 Balloons, 200 Vendors)

1996

6,485 households in Census

2010 2019

1871

Town of Erie settlement platted and began receiving shipments via Union Pacific Railroad

1874

1929

Erie High School Girls Basketball won the State Championship 1978

Last coal mine closed

2008

63,000 sq. ft. Community Center opened 2012

Erie Parkway official corridor into Town from I-25

9,912 households

in Census

AWARDS









 $\overline{1874}$

Contact Us

ERIE TOWN HALL

645 HOLBROOK STREET PO BOX 750

ERIE, CO 80516

303.926.2700

